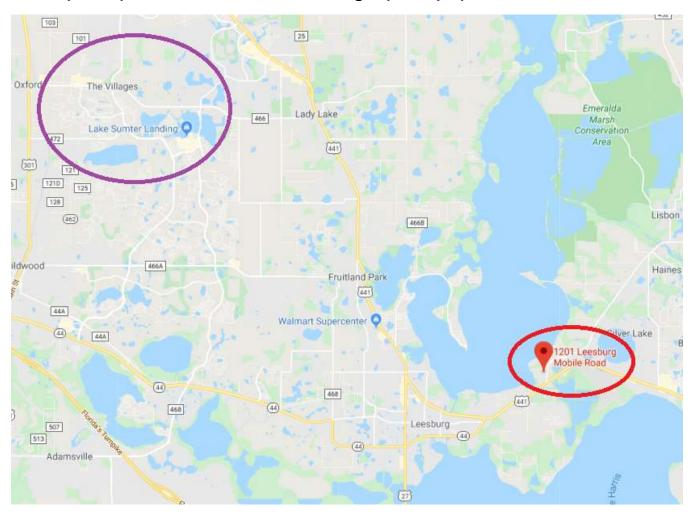
# Sabal Bluff Preserve, Herlong Park and Venetian Gardens

**Address of First Venue:** Sabal Bluff Preserve, 1201 Leesburg Mobile Rd, Leesburg, FL 34788

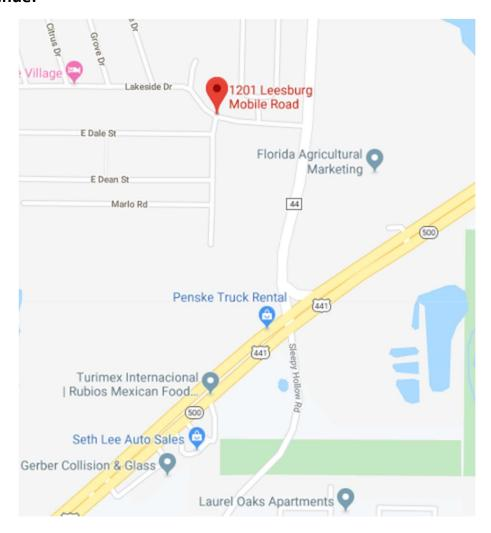
# **Link to Venue on Google Maps:**

 $\frac{\text{https://www.google.com/maps/place/1201+Leesburg+Mobile+Rd,+Leesburg,+FL+34788/@28.8281578,-}{81.8349206,17z/data=!3m1!4b1!4m5!3m4!1s0x88e7bfb0b147e477:0x3fa37a76f6ddba4!8m2!3d28.8281531!4d-81.8327319}$ 

## Venue (in Red) Location Relative to The Villages (in Purple):



# **Detail of Venue:**



## Directions if Driving From Belks (on 441) Parking Lot (27 minutes, 13.5 miles)

- Turn right onto US-27 S/US-441 S
  - o Drive 8.7 mi
- Use the left 2 lanes to turn slightly left onto US-441 S
  - o Drive 4.1 mi
- Use the left 2 lanes to turn left onto County Rd 44 E
  - o Drive 0.2 mi
- Turn left onto Leesburg Mobile Rd
  - Drive 500 feet (do not enter mobile home park); the parking area is straight ahead

# Directions if Driving From The Rohan Regional Recreation Center (21 minutes, 10.6 miles)

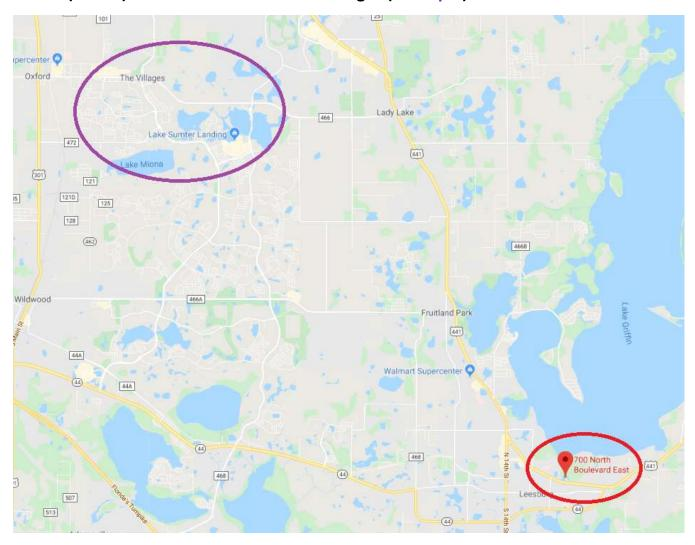
- From Morse Boulevard, turn left onto FL-44 E/E Co Rd 44
  - o Drive 0.3 mi
- Turn right onto FL-44 E/South St
  - o Drive 3.6 mi
- Use the right two lanes to turn right onto US-441 S/North Blvd E
  - o Drive 1.8 mi
- Use the left 2 lanes to turn left onto County Rd 44 E
  - o Drive 0.2 mi
- Turn left onto Leesburg Mobile Rd
  - Drive 500 feet (do not enter mobile home park); the parking area is straight ahead

# Address of Second Venue: Herlong Park, 700 North Blvd E, Leesburg, FL 34748

## **Link to Venue on Google Maps:**

 $\frac{\text{https://www.google.com/maps/place/700+North+Blvd+E,+Leesburg,+FL+34748/@28.815007,-}{81.8708291,17z/data=!3m1!4b1!4m5!3m4!1s0x88e7c008569f9c15:0x31d19f053bcdf447!8m2!3d28.8150023!4d-81.8686404}$ 

# Venue (in Red) Location Relative to The Villages (in Purple):



## **Detail of Venue:**



# Directions if Driving From First Venue (5 minutes, 2.8 miles)

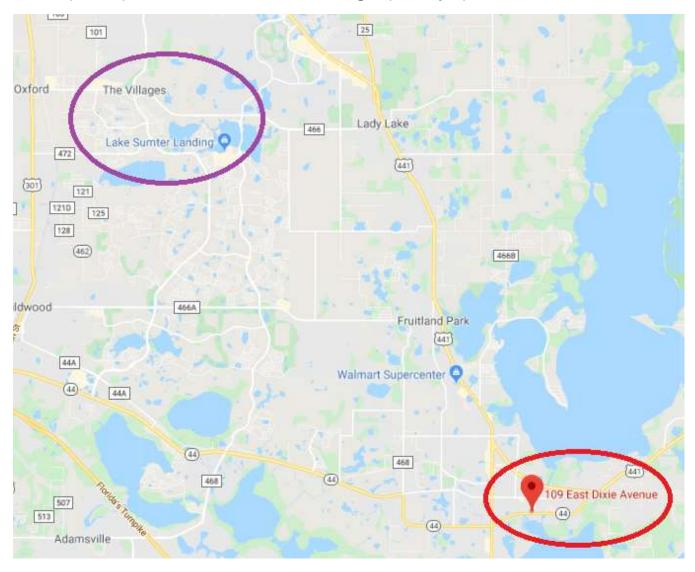
- Head east on Leesburg Mobile Rd toward County Rd 44 E
  - o Drive 500 ft
- Turn right onto County Rd 44 W
  - o Drive 0.2 mi
- Turn right onto US-441 N
  - o Drive 2.5 mi (park is on your right)

# Address of Third Venue: Venetian Gardens, 109 E Dixie Ave, Leesburg, FL 34748

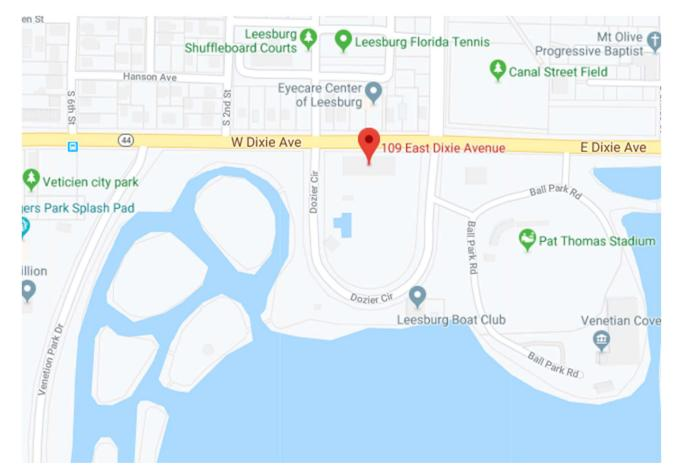
## **Link to Venue on Google Maps:**

https://www.google.com/maps/place/109+E+Dixie+Ave,+Leesburg,+FL+34748/@28.8063887,-81.8767385,17z/data=!3m1!4b1!4m5!3m4!1s0x88e7c00379cf0d59:0x25664e0067d39b8f!8m2!3d28.806384!4d -81.8745498

# Venue (in Red) Location Relative to The Villages (in Purple):



#### **Detail of Venue:**



# Directions if Driving From Second Venue (3 minutes, 1.0 mile)

- Head west on North Blvd E toward N Kaolin St
  - o Drive 0.3 mi
- Turn left onto N. Canal St
  - o Drive 0.6 mi
- Turn right onto E Dixie Ave
  - Drive 250 ft (park is on your left)